
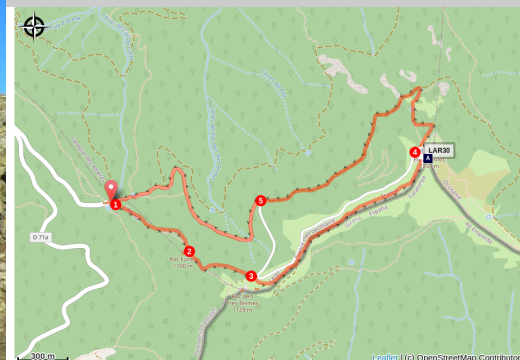


Col de l'Ouillat - Pic Néoulous

Albères - LAROQUE DES ALBERES



(Elisabeth Coste)



A hike that allows you to reach the summit of the Albères and enjoy a breathtaking view of the two Catalonias while conserving your energy.

Discover the Albères State Forest and its stunning panoramas. On one side, you'll see the sea and the Roussillon plain; on the other, Catalonia and the Canigou.

Useful information

Practice : Hiking

Duration : 2 h 30

Length : 6.1 km

Trek ascent : 355 m

Difficulty : Medium

Type : Boucle

Themes : Pastoralism, Point de vue, Géologie, Sommet, Refuge

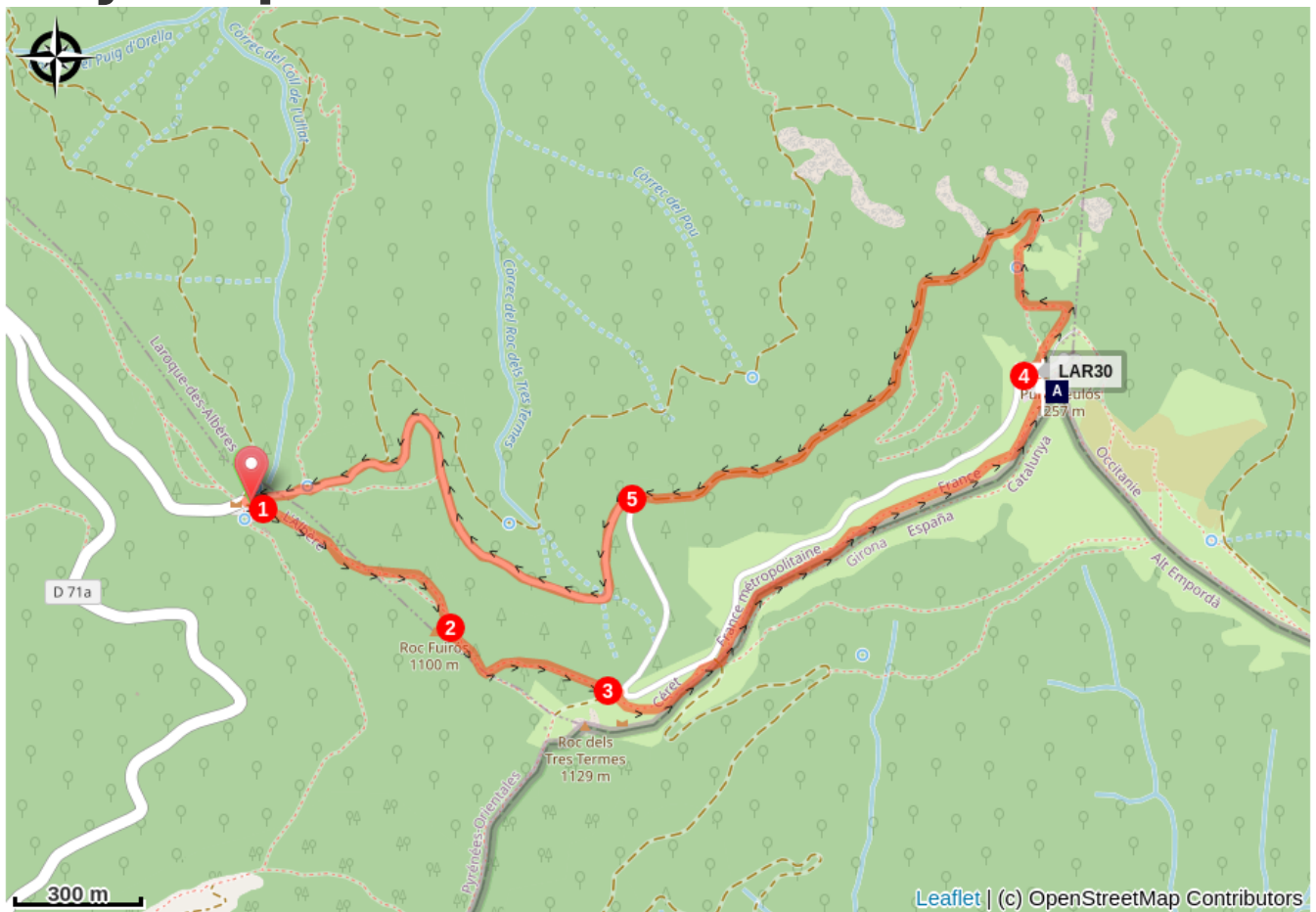
Trek

Departure : Col de l'Ouillat

Arrival : Col de l'Ouillat

1. From the chalet at Col de l'Ouillat, head left and take the small path on the right (yellow markers).
2. Pass under the Roc Fuiros.
3. At the base of Pic des Trois Termes, follow the border to the summit, Pic Neoulous.
4. Then, descend to the left along the trail through the forest.
5. At the hairpin turn, go left back to the starting point.

On your path...



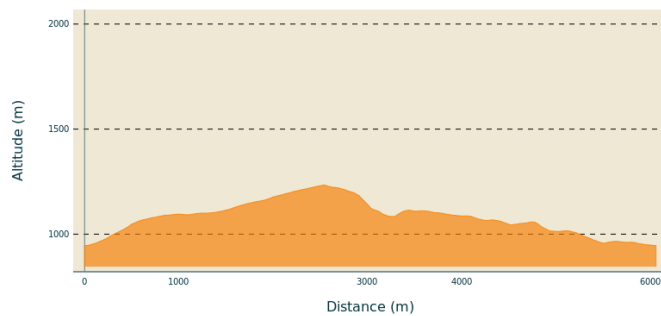
 Puig Neulos (A)

All useful information

Advices

Bring water, snacks or a picnic, a cap, a windbreaker, and good hiking shoes. Be mindful of the elevation gain and check the weather before you leave! Take your trash with you.

Altimetric profile



Min elevation 945 m
Max elevation 1234 m

Access

D900, D71b, D71, D71a

Advised parking

Parking at Col de l'Ouillat

On your path...



Puig Neulos (A)

Culminating at 1256 meters above sea level and marking the border between France and Spain, Puig Neulos is the highest point of the Massif des Albères. On this promontory, one is very quickly seized by the contrast of the stone tower, and the television relay station. The view is breathtaking. We can clearly see the Roussillon plain bordered by the sea, the Pyrenees mountain range to the west, and the Ampurda plain where the rocky coast comes to die gently in the Bay of Rosas. Attribution : Aurelie Rubio