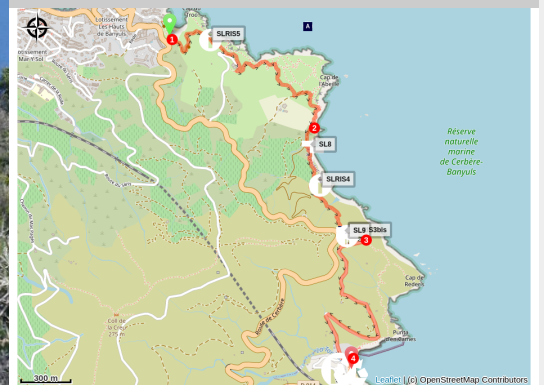


(E12-Coastal Path/guide 2022) Troc Beach/Banyuls-sur-Mer - Peyrefite Beach

Côte Vermeille - BANYULS SUR MER



(Elisabeth Coste)



Trail of the Cerbère-Banyuls Marine Nature Reserve.

This hike represents one of the wildest sections of the coastal path, and arriving at Peyrefite Beach is a delightful surprise. During the season, several water activities are offered there, such as the underwater trail (open in July and August) and kayak rides.

Useful information

Practice : Hiking

Duration : 2 h

Length : 4.4 km

Trek ascent : 232 m

Difficulty : Hard

Type : Traversée

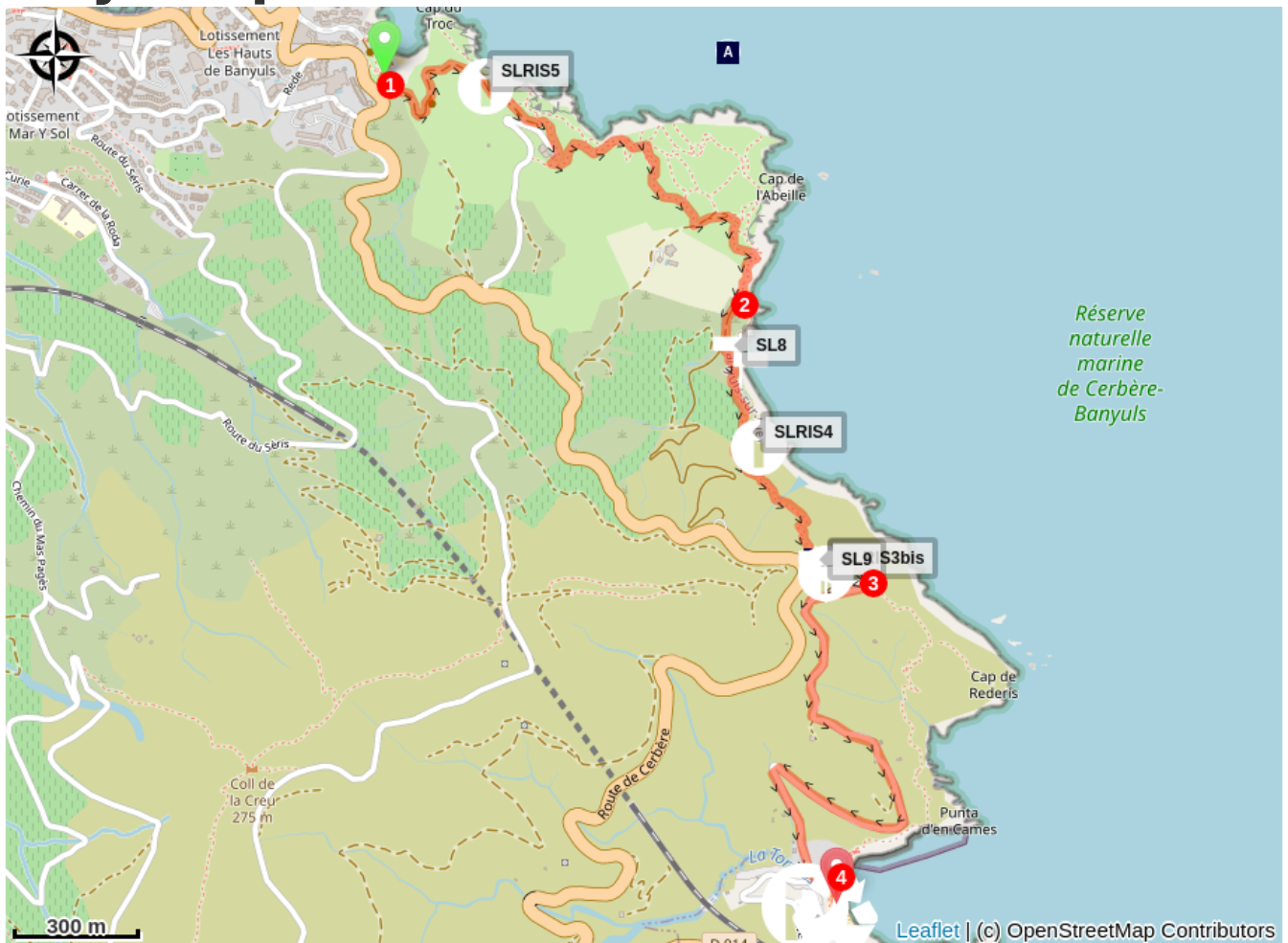
Trek

Departure : Troc Beach/Banyuls-sur-Mer

Arrival : Peyrefite Beach

1. Start from Troc Beach and follow the trail markings.
2. Pass above Taillelauque Beach, one of the beautiful coves along the route. Along the way, signs provide information about the sites you pass.
3. NOTE THE DIVERSION THROUGH THE VINEYARDS TO REACH PEYREFITE.
4. The arrival point is at Peyrefite Beach."

On your path...



Le Dôme (A)



Viewpoint orientator of Cap Rederis (B)

All useful information

Advices

In the height of summer : Remember to bring your swimsuit, mask, and snorkel for a swim in the coves to observe underwater wildlife.

Enjoying nature? Love it? Take care of it...

As you hike along this trail, you'll find regular waste collection points at your disposal. In respect for this exceptional space, frequented by tens of thousands of hikers and walkers each month, we kindly ask you to deposit all your waste (glass, paper, food scraps, etc.) at these collection points. Please also pick up any litter you may come across during your walk.

Environmental sensitive areas

Along your trek, you will go through sensitive areas related to the presence of a specific species or environment. In these areas, an appropriate behaviour allows to contribute to their preservation. For detailed information, specific forms are accessible for each area.



Réserve Naturelle Marine de Cerbère-Banyuls

Sensitivity period: January, February, March, April, May, June, July, August, September, October, November, Decembre

Réserve Naturelle Marine de Cerbère-Banyuls

Zone Natura 2000 Directive Habitat

Sensitivity period:

Zone Natura 2000 Directive Oiseaux

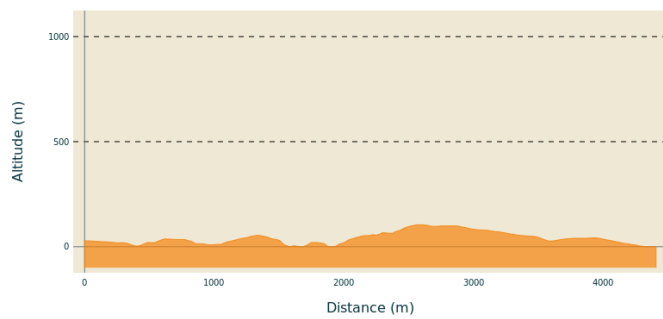


Zone Natura 2000 Directive Oiseaux

Sensitivity period:

Zone Natura 2000 Directive oiseaux

Altimetric profile



Transports

bus 1€

Advised parking

The housing estate parking lot

Access

D914

On your path...



Le Dôme (A)

Located on the north face of the Cape of Abeille, the "Dome" owes its name to its configuration. This site has a large rocky outcrop approximately 70 meters long and 15 meters wide and has some major faults. The depth varies between 10 meters to the south and 19 meters to the north. The interest of the site is around and on the Dome (between 12 meters and 5 meters).

Attribution : Frédéric Hédelin



Viewpoint orientator of Cap Rederis (B)

Enjoy this panoramic point of view to observe the landscape.

Attribution : www.tables-orientation-pyrenees.fr