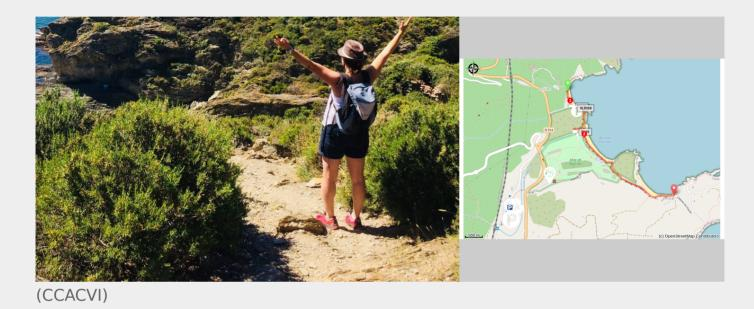


Sentier littoral - The bay of Paulilles

Côte Vermeille - PORT-VENDRES





A short walk between two bathings and a little bit of history...

Between beach and historic site you'll discover the exceptional site of the Handle of Paulilles. Visit the old Nobel dynamite factory of and the Catalan barque's workshop

Useful information

Practice: Hiking

Duration: 30 min

Length: 1.2 km

Trek ascent: 14 m

Difficulty: Easy

Type: Traversée

Themes: Fauna, Flora, Point de

vue, Géologie, Littoral

Accessibility: Fauteuil roulant,

Poussette

Trek

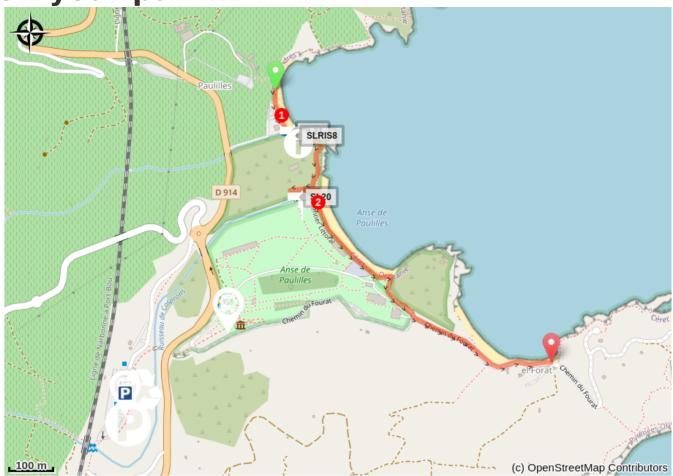
Departure : Bernardi Beach Arrival : Bernardi Beach

Markings: - PR

- 1. Begin the walk from the Beach of Bernardi, walk along the beach southward, cross the river bed and take the path which leads to the promontary. Continue the path along the fences and come back to the bed of Cosprons. Take the left headed for the beach.
- 2. There are two possibilities:
- Take a break and discover the conservation area of Paulilles (free entrance). Then use the first opening of the German wall..
- Or, cross the beach to return to the coastal path in the direction of Banyuls. At the extremity, go into the opening in the wall of the Germans, continue on the path which leads to the hamlet of the Fourat and to the third beach, then follow the fitted path until Banyuls-sur-Mer.

Tucked between the Cape Béar and the Cape Oullestrell, the old dynamite factory Nobel was restored magnificently in 2008, thanks to the Conservatory of the coastline and to the General Council of the Pyrénées-Orientales. The richness of its history, the beauty of its landscapes, the spirit of the place and the renovation respectful of its memory and forward-looking already make it one of the most interesting sites of the territory. There are a lot of activities like the Catalan barque's workshop .

On your path...



All useful information



A Advices

You enjoy nature, You like it, take care of it...

Along the hiking trail, rubbish bins are at your disposal. Every month over tens of thousands of hikers and walkers visit this exceptional site. Please do not litter and use the rubbish bins (glass, plastic, rubbish etc...). Also, please dispose of any litter you might find along the trail. Help keep this site clean with simple yet essential gestures. Lets give back to nature what nature gave us.

The summer is the best period to visit Paulilles. To park easily we advise you to come before 10 am. You can also use a bus (1€). Bus stop: Paulilles.

Environmental sensitive areas

Along your trek, you will go through sensitive areas related to the presence of a specific species or environment. In these areas, an appropriate behaviour allows to contribute to their preservation. For detailed information, specific forms are accessible for each area.

Zone Natura 2000 Directive Habitat

Sensitivity period:

Zone Natura 2000 Directive Oiseaux

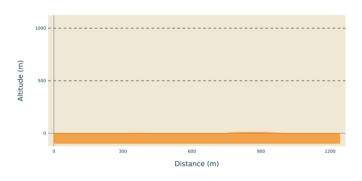


Zone Natura 2000 Directive Oiseaux

Sensitivity period:

Zone Natura 2000 Directive oiseaux

Altimetric profile



Min elevation 0 m Max elevation 10 m

Transports

Parking lot of Paulilles

Advised parking

Car park Bernardi beach car park Paulilles