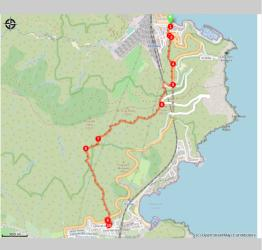


# (E 12 - GR 92) From Portbou to Colera



Côte Vermeille





(OT Llançà)

Walk between Franco bunkers, dry stone terraces and protected natural spaces while enjoying spectacular panoramic views

Beginning of Gr-92. Panoramic view from the Coll del Frare. The Francoist bunkers 1942-1950. Dry stone terraces and protected natural spaces

#### **Useful information**

Practice: Hiking

Duration: 1 h 45

Length: 3.8 km

Trek ascent: 272 m

Difficulty: Medium

Type: Traversée

Themes: Point de vue

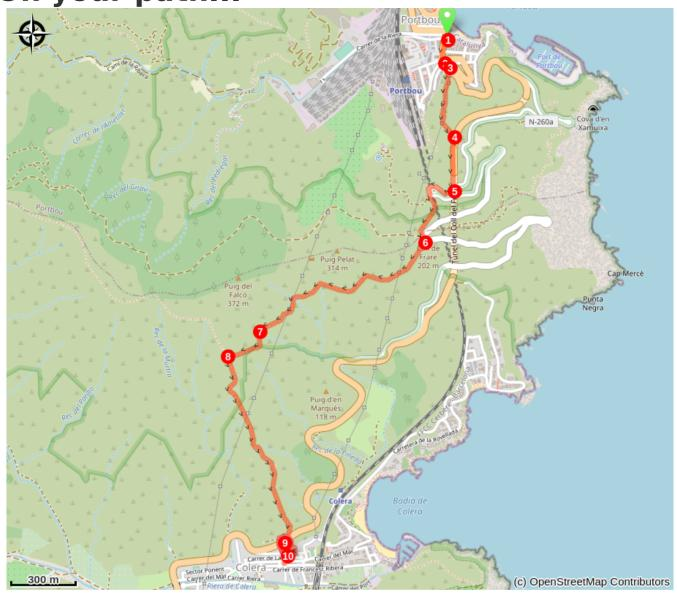
# **Trek**

Departure : Tourist Office of Portbou Arrival : Plaza Pi Maragall in Colera

Markings : **□** GR

- 1. From the Tourist Office on the Maritime promenade, take the N260 road, rue Alcalde Miguel Cabré.
- 2. the starting point for the GR92 is at the corner of the veterinarian's house, rue Frédéric Marès, Take the first staircase to access and cross rue Muntanya.
- 3. Go up a second staircase to find the path that goes up to Coll del Frare.
- 4. The road crosses one of the tunnels of the new highway. You will find a house next to the old road, Chez Tonicus.
- 5. Go to the old road, continue until the bend where there are two paths, take the one that goes up.
- 6. Coll del Frare overlooking the entire Cap de Creus and the Mar d'Amunt. Continue on the path which is in the southern part of the ridge.
- 7. Parallel to the mountain, the path reaches Pla de les Vagues.
- 8. Downhill path.
- 9. Access to the N-260. Cross the road and reach the parish of Sant Miquel de Colera by a small path.
- 10. Continue along Esglesia Street until you reach the stairs and go down to the town hall where the tourist information point is located.

On your path...



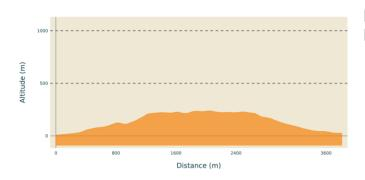
# All useful information



#### **A** Advices

Hiking for everyone, just take into account the wind, not recommended on days of strong tramontane.

### **Altimetric profile**



Min elevation 8 m Max elevation 238 m

## **Transports**

www.sarfa.es www.renfe.com

# **Advised parking**

Sauf les mois d'été avec une activité des restaurants, vous pouvez vous garer sur la promenade Maritime.

#### Access

Access by train, lines R11 and RG1, and by road N-260. www.sarfa.es www.renfe.com